useful informations

LIST OF HERITAGE BUILDING

São Bartolomeu church

Casa da Obra ou Solar da Família Matos Pereira (house) Nossa Senhora das Preces Santuary in Vale Maceira

São Lourenço Chapel in Chão Sobral

PLACES OF INTEREST

"S" house.

Nossa Senhora das Preces Santuary

Alvôco das Várzeas river beach

Medival bridge

São Bartolomeu church.

PLACES TO EAT

_ Aldeia das Dez:

Restaurant "João Brandão" - 238 67 00 10 / Email: info@quintadageia.com

Alvôco das Várzeas:

Café Snack-Bar " A Sobreira" - 238 66 61 16

PLACES TO STAY

Aldeia das Dez:

Quinta Geia - 238 67 00 10 / Email: info@quintadageia.com - Rural Tourism _ Alvôco das Várzeas:

Quinta da Moenda - 238 66 64 43 /Email: quintadamoenda@gmail.com - Rural Tourism Ponte das Três Entradas:

Quinta Relva do Trigo - 238 67 71 05 / Email: info@relvadotrigo.com - Rural Tourism

HANDCRAFT

Clogs

Tin

Weaving Wood Works

Stone Works

Rag blankets

GASTRONOMY

Goat stew

River fishes

Local deserts

Greaves

Roasted goat

Arbutus berries grapa

Sponge cake

Rice pudding



River Beach of Alvôco das Varzeas

trail signage



right way



wrong way





code of conduct

Follow sign-posted trails only; Avoid making unnecessary noise; Never scare the animals; Do not damage any vegetation; Do not litter and leave no trace of your visit; Do not light fire; Do not recollect or damage plants or rocks; Be kind to people you find along the way;

useful contacts

SOS Emergency: 112 SOS Forest Fires: 117

Anti-venom informations: 808 25 01 43 Oliveira do Hospital Police: 238 60 27 07 Fire Department: 238 60 27 27 Health Center: 238 60 02 50

Trail Promoter _ Oliveira do Hospital Municipality: 235 60 52 50

Tourism Office: 238 60 92 69 Parish Council of Aldeia das Dez: 235 67 10 09

Parish Council of Aldeia das Dez: 235 66 10 26 Schist Village Network - ADXTUR: 275 64 77 00; 960 10 18 73

www.aldeiasdoxisto.pt

promotors









_support






_walking trail process of registration and approval by









distance

5h 15min

altitude variation

altitude máx/min

loop







Aldeia das Dez I - Schist Walking Trail

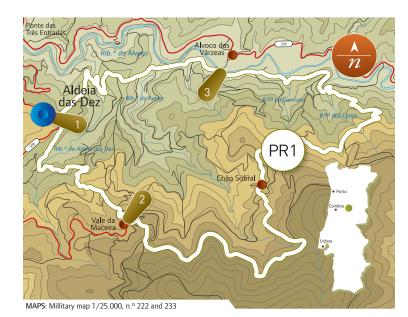
Walk direction: Anticlockwise

The Schist Walking Trail 1 of Aldeia das Dez is a circular trail that starts and finishes in Alfredo Duarte square in Aldeia das Dez village and it goes in direction of Vale Maceira. After passing by the house of the "S" it goes down along the stream on trails surounded by agricultural fields. The trail goes now to Vale Maceira where is located the Nossa Senhora das Preces santuary and the botanic garden. Without a question, this is a unique place of rare beauty that is worthed to look on.

By continuing the route we will find the chapel of Santa Eufemia and the former forest house. At this point, we can do a bypass route for Nossa Senhora das necessidades chappel, this is also a reference site, located at 1230 meters of altitude. Continuing the route turning left and heading towards Chão Sobral, we are stunned with a spectacular view over the Serra da Estrela mountain range and the surrounding region.

In Chao Sobral we laeave the village by narrow streets, passing streams and valleys, sighting old schist houses until we arrive to ancient Medieval bridge and river beach of Alvoco of Vázeas.

In here, we can rest a bit to enjoy the clear waters of the river and all its surroundings. We continue along the banks of the river Alvoco to enter again in a forested area which leads us back to Aldeia das Dez village.



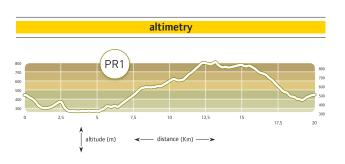
Points of interest and distance to the starting point:

- 1 "S" House 50m
- 2 _ Shrine of Nossa Senhora das Preces _ 3500m
- 3 _ Alvôco Várzeas River Beach and Medieval Bridge 15800m



Departure and arrival point:

Largo da Rua dos Entalhadores, Aldeia das Dez (N 40°17.720' W 7°51.957')

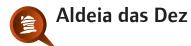








All year. Beware of high temperatures in the summer and slippery terrain in the winter.





Aldeia das Dez village is the home parish and celebrates in the first Sunday of July the pilgrimage to Nossa senhora das Preces Sanctuary from the eighteenth century, located at 1242 meters on Mount Colcorinho.

The Mount Colcorinho is located in Acor mountain range at 1242 meters and is part of the Parish of Aldeia das Dez. Its name dates back, depending on the version, to the presence of the Romans and "Lusitanos". This hill was formed approximately 600 million years ago together with the Estrela mountain range. Geologically it is essentially formed by schist. It is a place of rare beauty that comes from the vast horizon that extends to from Estrela to Caramulo and from Montemuro and Açor mountains range. It's probably one of the best places to watch the sun rise and the sun set. At the top of the hill is the chapel of Na Sr.a das Necessidades, which is part of the sanctuary of Na Sr.a das Preces.